Overall Borings Provide Information Supporting



- Supplemental Geotechnical Investigation; Upland, Marine (engineering parameters for design)
- Environmental Borings
 - Baseline characterization of materials for disposal or re-use
 - Materials Management testing as required for placement or disposal (material management plan)
 - e.g. 206,000 cy of material needed for north island expansion
 - Amended Tunnel Boring Machine (TBM) material

Summary



This Webinar provided for -

- ~ Overview of the Sampling and Analysis Plan
 - *Purpose, Objective, and DQOs
- ~ Use of information for Baseline Characterization *Beneficial reuse/Material Disposition/Disposal
- ~ Provides Initial Background Analytical information
- ~ Depicts Locations for North and South Island
- ~ Defines the TBM/STP/WTP process, and generated waste streams
- ~ Sampling provides material for bench scale testing







Project: I-64 Hampton Roads Bridge-Tunnel Expansion **Project No.:** 0064-M06-032

Client: VDOT

Meeting Title: HRBT Expansion Project – Environmental Progress Meeting

Date: May 29, 2019 (Wednesday)

Time: 9:00 AM – 10:30 AM

Location: Hilton Doubletree (Military Highway, VA) – Conference Hall

Attendees:

Name	Initial	Affiliation	Phone	email address
Peter Reilly	PR	VDOT	(757) 323-3307	peter.reilly@vdot.virginia.gov
Scott Smizik	SS	VDOT	(804) 371-4082	scott.smizik@VDOT.virginia.gov
Jeff Hannah	JH	DEQ	(757) 518-2146	jeffrey.hannah@deq.virginia.gov
Melinda Woodruff	MW	DEQ	(757) 518-2174	melinda.woodruff@deq.virginia.gov
Brian Hawley	ВН	Stantec	(540) 908-5528	brian.hawley@stantec.com
George Janek	GJ	USACE	(757) 201-7135	george.a.janek@usace.army.mil
Kim Blossom	KB	VHB	(757) 509-0736	kblossom@vhb.com
Chris Frye	CF	VHB	(757) 503-3796	cfrye@vhb.com
Allison Lay	AL	VMRC	(757) 247-2254	allison.lay@mrc.virginia.gov
David Barrier	DB	HRCP	(514) 663-9198	david.barrier@vinci-construction.com
Jose Ignacio Martin Alos	JA	HRCP	(404) 702-1030	jimartinalosb@dragados-usa.com
Frederic Sciblo	FS	HRCP	(757) 839-2288	frederic.sciblo@vinci-construction.com
Solene Vazelle	SV	HRCP	(757) 933-0878	solene.vazelle@vinci-construction.com
John Duschang	JD	DJV	(845) 596-7953	john.duschang@hdrinc.com
Doug Gaffney	DG	DJV	(856) 924-3363	douglas.gaffney@mottmac.com
Jeffrey Han	JHa	DJV	(646) 235-4288	jeffrey.han@hdrinc.com
Angela Stowe	AS	DJV	845-216-3052	angela.stowe@hdrinc.com
Taylor Sword	TSw	DJV	(757) 672-4528	taylor.sword@mottmac.com
Ellen Moore	EM	DJV	973-912-3356	ellen.moore@mottmac.com
Nathan Wageley	NW	DJV	703-470-2040	nathan.wageley@mottmac.com
Larissa Ambrose	LA	VDOT	757-956-3187	larissa.ambrose@vdot.virginia.gov
Taylor Sprenkle	TSp	WRA	804-366-4097	tsprenkle@wrallp.com
Laurel Williams	LW	WRA	757-599-5101	lwilliams@wrallp.com
David O'Brien	DO	NOAA	804-684-7828	david.l.obrien@noaa.gov
Emily Hein	EH	VIMS	804-684-7482	eahein@vims.edu





Meeting Notes:

No.	Description	Action
1	Introduction	
1.1	DG – (DJV): Opened meeting and provided framework as to the purpose of the meeting, and presented the outline of topics to go over during this presentation (see attached).	
2	Environmental Permitting Schedule	
2.1	Slide presented the recent and upcoming permitting activities and anticipated dates. The JPA pre-application meeting is set for July 10, 2019.	
2.2	Draft SAP submitted May 16, 2019 with follow-on webinar on May 22, 2019. Minutes from the webinar were sent out on Friday May 24, 2019 and contained dates requesting comments. This prompted some discussion on expectations for responses to submittals and or comments. This was further discussed at the end of the presentation and was a topic on the last agenda item. In general, the agencies requested more time to review submittals.	
	It was resolved that all comments on the SAP are due on June 14, 2019.	
2.3	JPA – For Supplemental Geotechnical Program (NWP6) submitted on Friday May 24, 2019.	
2.4	GJ (USACE): Avoid permit modifications (goal for submission/try to include all the information at submittal of the JPA). There should be an emphasis on minimization and avoidance and should also include demolition of existing trestles. JH (VDEQ) stated that the JPA should include the construction of the temporary trestles in proximity to SAV beds on the Hampton side of the bridge tunnel and the temporary trestles at Bay Avenue/Oastes Creek and at Mason Creek. GJ will need information related to effluent content/composition/discharge rate, and size and location of the outfall for inclusion in his public notice. DG replied that this information will be included, and is being developed for the VPDES application.	
2.5	JH (DEQ): Recommended that future meetings should include representatives from cities of Norfolk & Hampton, VA (contacts provided): Seamus McCarthy (Norfolk - Environmental Planning Manager) 757-664-4363 seamus.mccarthy@norfolk.gov David Imburgia (Hampton - Environmental & Sustainability Manager) 757-728-5221 dimburgia@hampton.gov	
	Follow-up note from VDOT: VDOT continues to coordinate with both localities on a routine basis. This coordination is done outside of the environmental process and at the management level. If either cities' environmental manager would like to learn more about the project, we would first recommend that inquire within their respective government to learn who their local point of	





No.	Description	Action
	contact is. If there are additional questions about the environmental process, they can contact Scott Smizik.	
2.6	CF (VHB): Asked whether the Local Wetlands Boards would have any jurisdiction or input and Allison Lay (AL) responded that the LWBs would defer to VMRC and are not taking action.	
3.0	Bathymetry Survey	
3.1	Bathymetry survey completed as of last Friday, May 24, 2019. Data is being post-processed.	
3.2	DG (DJV): highlighted Willoughby Spit area which was included, as this area is being considered for laydown and refuge area for marine vessels. The bathymetry is needed to determine any further needs for vessel access both the Willoughby Spit area and along the trestle/bridge complex for construction/access.	
4	Planned Supplemental Geotechnical Program and NWP6	
4.1	DG (DJV): Presented a slide on the Willoughby Spit area and additional planned geotechnical program as some necessary construction support activities may be conducted to facilitate construction. When discussing minimum water depths for marine construction equipment, it was decided to be consistent and use NAVD 88 vertical datum.	
5	Sampling and Analysis Plan (SAP)	
5.1	A quick overview of the SAP was presented primarily summarizing what was presented in the Webinar on May 22, 2019. In review discussion of the TBM process, noted that it is a piped, closed system in contrast to the Thimble Shoal EPB TBM which used a conveyor with 'muck' at discharge. The HRBT TBM will pipe the slurry to a separation process at the Slurry Treatment Plant (STP).	
	Discussion on the SAP included a request for toxicity sampling by EH (VIMS), and further discussion to look at toxicity sampling of the filtrate water off the filter press prior to the WTP as an indication of "worst-case" scenario.	
	For beneficial use of excavated material at the North Island Expansion, GJ reminded the team that certified clean material is a requirement for in-water beneficial re-use per 404B-1 Guidelines.	
	In review of the Process Flow Diagram for the TBM and the solids removal (slurry treatment plant) portion, discussion included that the large solids (>6mm) will be characterized and then	





Description	Action
potentially be considered for reuse in concrete mix, for example, for tunnel ballast material. Solids less than 6mm and the filter cake will be sampled and tested.	
HRCP clarified that it would only be for concrete not for fill.	
Material from the tri-cell area of South Island will have a focused evaluation for potential reuse of this material in construction of the expansion planned at the North Island	
GJ re-stated that a critical information for USACE would be to know how many gallons of discharge and type of pollutant for the public notification.	
It was resolved that all SAP comments are due on June 14, 2019.	
Update on Habitat Condition Assessment (HCA)	
HCA information was presented, and a narrative was provided.	
The HCA is progressing, yet not completely ready to confirm impact area / areal extent as certain design elements have yet to be defined and this information will be critical to the HCA for establishment of areal extent potentially impacted The internal design milestone of June 11, 2019 will be a point in time when these elements will be more clearly defined.	
Currently developing habitat model units – HRCP provided reference projects. HRCP asked if anyone had any additional representative projects and would be soliciting additional input in future meetings.	
Currently the existing condition analysis is being performed.	
EH (VIMS): Reported that VMRC had requested VIMS to comment on NWP6 JPA Geotech submission.	
JH (DEQ): Reported that there would be No DEQ comment on NWP6.	
JD (DJV): Described the MMPA consultation and the IHA which authorizes Takes during pile driving.	
Update on MMPA and IHA	
The update on the MMPA discussion provided information on getting determination of means and methods for pile type and construction methodologies – and subsequently thereof being able to model the acoustical aquatic impacts and establish the working parameters, this will be an on-going discussion in the next several weeks.	
an ab	d methods for pile type and construction methodologies – and subsequently thereof being le to model the acoustical aquatic impacts and establish the working parameters, this will be





No.	Description	Action
8	Early Design and Access Plans for the Roads and Trestles (incl. Oastes and Mason Creeks)	
8.1	The early design and access plan slides were presented and reviewed. As part of the presentation focus on where temporary work trestles / platforms were being planned and discussed. In the planning process minimization of impact area and extent is being integrated into the planned construction and evaluated as to which method is the most beneficial to the project both from a construction viewpoint as well as a minimal impact to the environment and surrounding community.	
8.2	 JD (DJV): Examples of design trade-offs include: How small can the trestle be, and resultant temporary impacts to the SAV at North end approach. Extended > 12months vs. wider trestle of lesser duration Temp. work platforms @ South Island Bay Avenue / Oastes Creek impacts (Norfolk) 	
8.3	GJ (USACE): Trestle option is better than fill along Oastes creek & wetland areas.	
8.4	JH (DEQ): Shading impact @ Bay Avenue EB temporary trestle #1 will need to be considered.	
8.5	 George Janek (USACE): There are concerns of flooding in vicinity of Mason Creek; tide gate controlled by the Navy; microtidal, poor flushing, Citizens complaining to city historically – expect feedback from Citizens again Mason Creek EB temporary trestle. Comment - Mason creek at one point was permitted for dredging though never executed. 	
8.6	EH (VIMS): Is the intent is to maintain traffic flows? JH (DJV): Replied that maintaining traffic flow is our objective.	
8.7	 Create standardized list for submitting: Standard POC for a mass communication (identify & provide contacts for agency); ease review question/comment process. Need to provide a clear review time period for submission reviews (realistic to allow for staff coordination, etc.) Webinars discussion sessions helpful to understand work/processes planned/staging/phasing, etc. Webinars accommodate agency schedules more than inperson meetings. Include all meeting minutes (webinars/breakout sessions) to all attendees including folks who generally attend, but were not in attendance. Provide future "virtual" meeting agenda (5-days prior) Suggested review schedule: 	





No.	Description	Action
	 Meeting minutes/summary and agenda = 5 working days Plan/mid-sized submissions = 10 working days 	
	 Final/large submissions = 30 working days JD (HRCP) suggested that concurrent reviews could be accomplished via Sharepoint. 	
8.8	AL (VMRC) mentioned that non-vegetated wetland areas including beaches (in the area of Willoughby Spit) and the island perimeters be identified in mapping.	
8.9	J. Hannah asked about the possible need for re-zoning at Willoughby Spit. HRCP team is investigating.	HRCP
8.10	EH (VIMS) — requested a far-field plume model for the VPDES outfall, and specifically NOT cormix. Emily Hein suggested Schism. MW suggested that the team should verify what model may be required by DEQ VPDES program staff. DG replied that HRCP would investigate.	
8.11	Establish Single Points of Contact (POCs)- for each agency: VA DEQ – Janet Weyland 757-518-2151 janet.weyland@deg.virginia.gov 408 Steve Powell 757-201-7788 stephen.j.powell@usace.army.mil USACE George Janek 757-201-7135 george.a.janek@ usace.army.mil VIMS Emily Hein 804-684-7282 eahein@vims.edu NOAA Dave O'Brien 804-684-7828 david.l.obrien@noaa.gov VMRC Allison Lay 757-247-2254 allision.lay@mrc.virginia.gov	
	Next agency meeting tentatively planned for Friday, 6/21/19 @ 10:00 am although it is recognized that this may be difficult for DO (NOAA) <i>Post Meeting Note: Meetings have been set for June 28.</i> • Suggest a two-part meeting • 1 st - session on pile driving (10am to 11am) • 2 nd session on monthly progress update (11am to 12pm) • Note: Date conflict with DO (NOAA)	

MEETING CLOSED





Agenda



- Introduction
- Environmental Permitting Schedule
- Bathymetry Survey
- Planned Supplemental Geotechnical Program and NWP6
- Sampling and Analysis Plan (SAP)
- Update on Habitat Condition Assessment (HCA)
- Update on MMPA and IHA
- Early Design and Access Plans for the Roads and Trestles (incl. Oastes and Mason Creeks)
- Common understandings for schedule/project documents best practices for communication, deadlines, and efficiency
- Additional Issues/Questions

Environmental Permitting Schedule



- Draft SAP submitted May 16, 2019
 - SAP Webinar conducted on May 22, 2019
 - Comments on the sampling of the beneficial reuse are respectfully requested by May 30, 2019
 - Comments pertaining to the bench scale testing are requested by June 14, 2019
- JPA for Supplemental Geotechnical Program (NWP6) submitted May 24, 2019
- Design and Construction Means and Methods Milestone June 11, 2019
 - Submit GIS shape file of island expansions to VIMS for hydrodynamic model review
 - "Discipline-specific" meeting Pile driving
- Next Monthly ENV agency meeting tentatively June 25, 2019
- JPA Pre-application Meeting July 10, 2019
- VPDES Pre-app meeting 1st week of August (5-9)
- Monthly ENV Agency Meeting tentatively Week of 19 August
- Section 408 meeting for entire project tentatively week of 26 August
- JPA submittal 30 August 2019

Activities and Project Progress



- Engagement of local Subcontractors to confirm means and methods per standard operations
- Engagement of DBE Demolition firm to support development of M&M of the existing bridges demolition
- Quantitative Design of Temporary Dock Trestle for the TBM unloading (number of piles and diameter)
- Determination of Bridge Work Trestle configuration to determine width and bearing capacity
- Confirmation of Draft point for barge/trestle work distinction with local vendors.
- Determination of mooring points needed for island expansions
- Technical task force to discuss off shore ground improvement
- Additives for TBM task force discussions

Bathymetry Survey

HAMPTON ROADS


COMMERCION PATTURES

JPA Appendix Q

Attachment Q-1

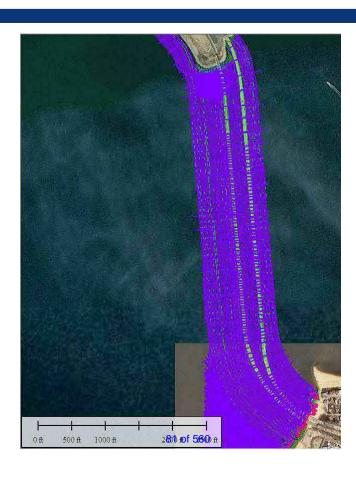
Official Correspondence

- Bathymetry Coverage Specific Sections
- To help identify construction / trestle access
- For use in HCA
- Data Process in next 3-4 weeks
- Northern Span Coverage




Southern Span Coverage





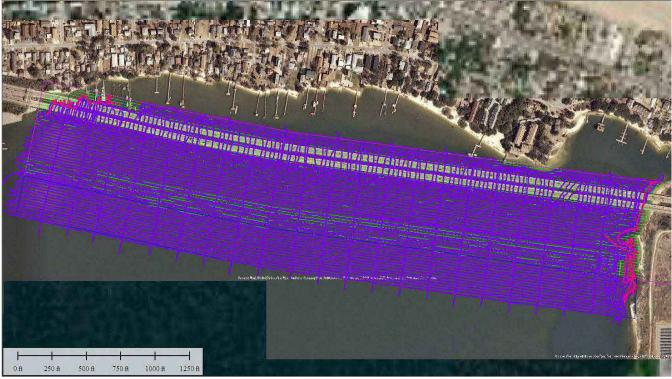
December 19, 2019





Willoughby Bay Coverage





82 of 560 December 19, 2019

Willoughby Spit Coverage

HAMPTON ROADS

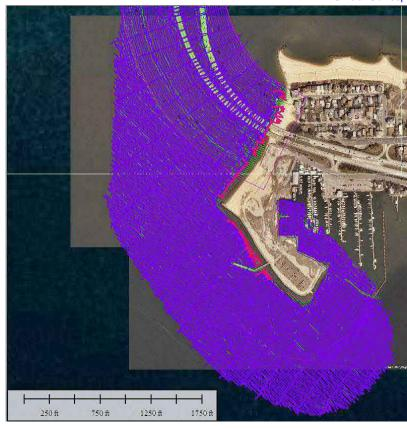
CONNECTOR PARTNERS

JPA Appendix Q

Attachment Q-1

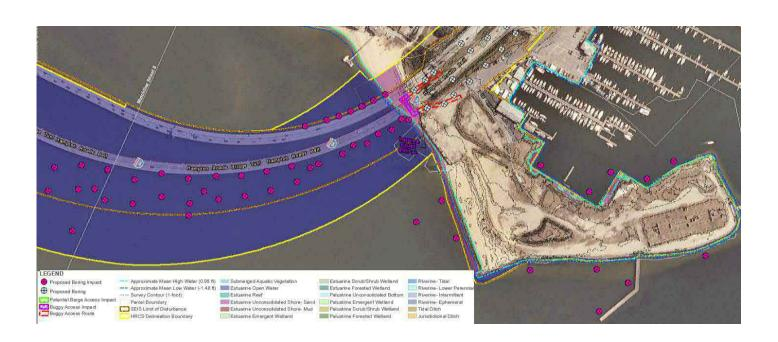
Official Correspondence

Consideration for additional laydown staging, and temporary vessel staging area at Willoughby Spit



Supplemental Geotech Program and NWP6





83 of 560 December 19, 2019

Sampling and Analysis Plan (SAP)




- Overview of the Tunnel Boring Machine
- 3D of South Island and Strata
- Process Flow Diagram for TBM and processes
- Summary of Sampling and Analysis Plan

Tunnel Boring Machine (TBM)



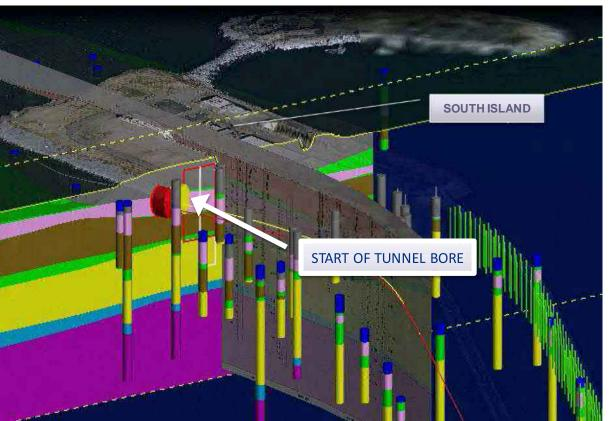
TBM SELECTION

Multi mode and Variable Density with Visitable Cutterhead



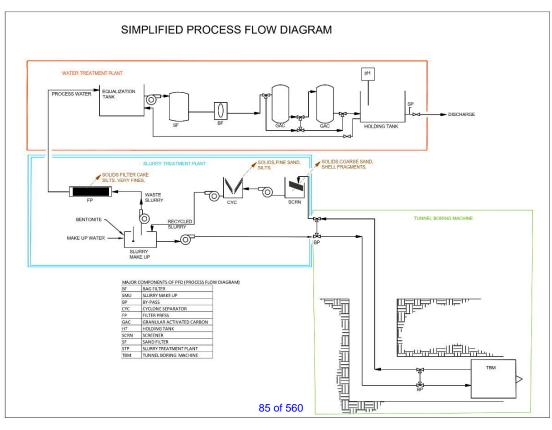
mber 19, 2019





Tunnel Boring Machine / Process





December 19, 2019

Summary of Sampling and Analysis Plan



Obtain Soil/sediment and
Water Samples for Analysis

Collected local along
planned excavation areas:
- tricell area / portal entry
- tunnel alignment

Analyses for a variety of

Media Collected and

Analyzed

chemical and physical

parameters

Integrated into Engineering Design and Materials

Management

PROVIDES FOR:

Baseline Characterization

Data to assist in Material Management Determinations

- Reuse
- Disposal

Allows for Material to be used in Bench Scale Testing

- Emulate the TBM process/slurry treatment and solids removal
- Provides sample of process water
- Assists with Engineering Design Data for WTP

Habitat Condition Assessment (HCA)



- Reference Projects used for HCA
 - The Parallel Thimble Shoals Tunnel Project,
 - The Midtown Tunnel Project (Elizabeth River, Portsmouth, Virginia),
 - The Atlantic Wood Industries Superfund Site (Elizabeth River, Portsmouth, Virginia), and
 - The Masonville Dredged Material Containment Facility Project (Patapsco River, Baltimore, Maryland).

86 of 560 December 19, 2019

MMPA Consultation



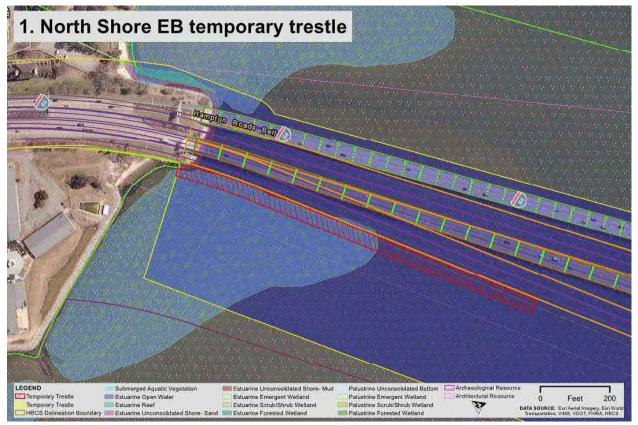
- In-Water Pile Installation
- Slurry wall construction and excavation
- Removal and temporary stockpiling of armor stones
- Berm construction
- Vessel Movement

MMPA Consultation



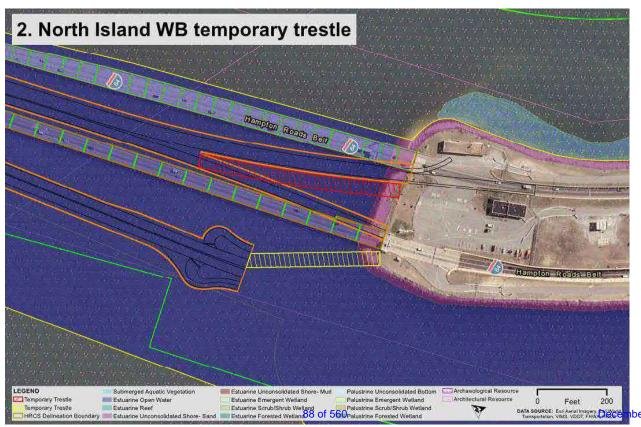
- Temporary Work Trestle and TBM Platform (steel hollow pipe piles)
- Incidental Take Authorization
- Not anticipated for ESA-listed marine mammals
- Construction Sequence and Multiple Locations





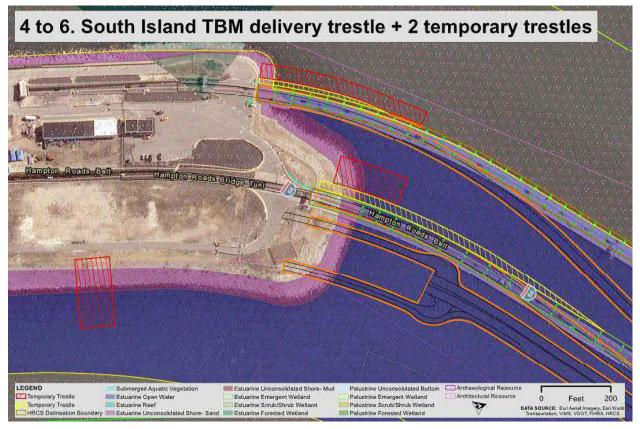
Early Design and Access





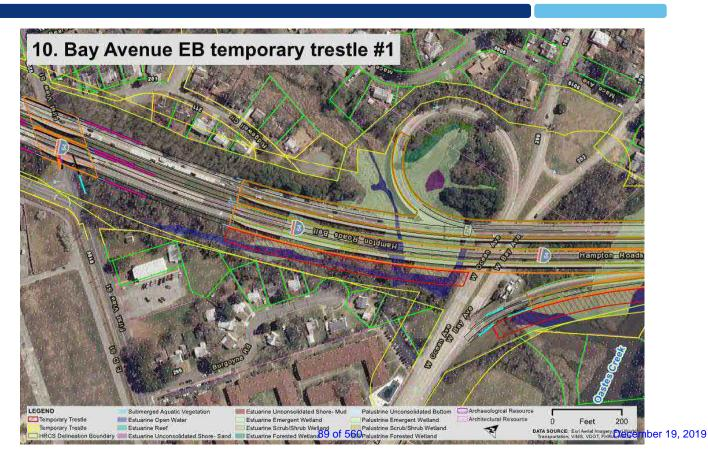
ber 19, 2019



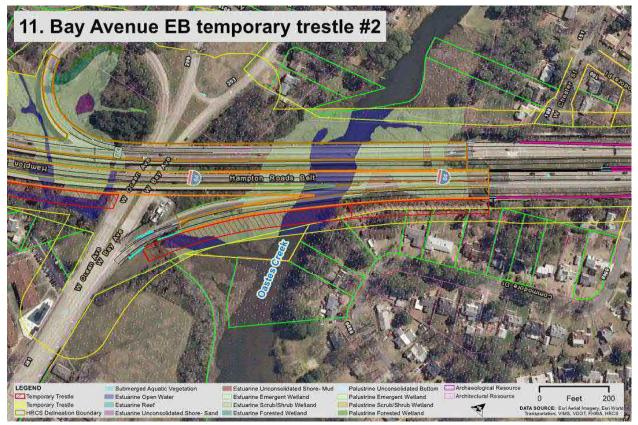


Early Design and Access



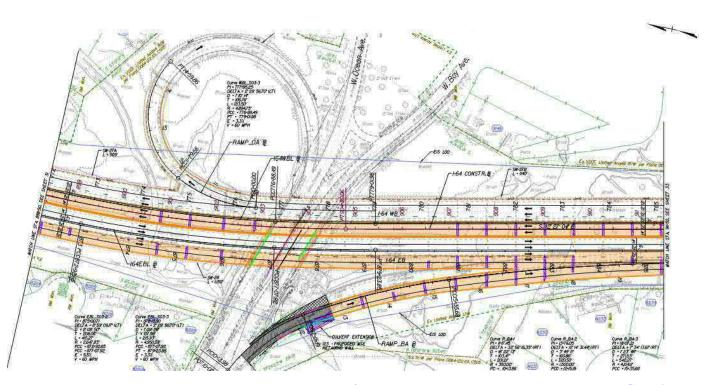






Early Design and Access – Ramp and Culvert

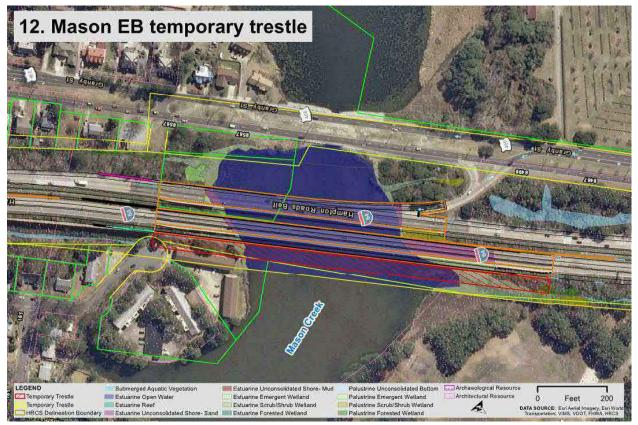




90 of 560 December 19, 2019

24

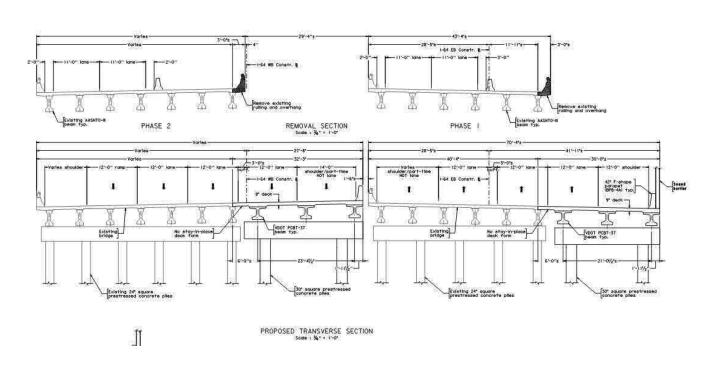




25

Early Design and Access – I-64 Over Mason Creek





91 of 560

Common Understanding for Schedule/Project Docs



- Partnering Workshops for key four to five topics
 - Marine Pile driving
 - VPDES outfall
 - Avoidance and minimization
 - Section 408
 - Compensatory Mitigation
- Expected outcomes
 - Best practices / common understanding
 - Establish level of detail expected for pre app
 - Engage Agencies
 - Efficiency in meeting deadlines

27

92 of 560 December 19, 2019





Project: I-64 Hampton Roads Bridge-Tunnel Expansion

Meeting Title: Monthly Environmental Agency Meeting

Date: June 28, 2019

DoubleTree Inn, Norfolk VA.

Location:

1500 N. Military Highway, Norfolk VA 23502

Attendees:

	Last	First		
Company	Name	Name	Phone Number	E-mail Address
VDOT	Smizik	Scott	(804) 371-4082	scott.smizik@VDOT.virginia.gov
VDOT	Utterback	James	(757) 802-0005	james.utterback@VDOT.virginia.gov
DEQ	Hannah	Jeff	(757) 518-2146	jeffrey.hannah@deq.virginia.gov
DEQ	Weyland	Janet	(757) 518-2151	janet.weyland@deq.virginia.gov
DEQ	Woodruff	Melinda	(757) 518-2174	melinda.woodruff@deq.virginia.gov
FHWA	Mazur	John	(804) 775-3329	John.mazur@dot.gov
FHWA	Sundra	Ed	(804) 775-3357	ed.sundra@dot.gov
Stantec	Hawley	Brian	(540) 908-5528	brian.hawley@stantec.com
USACE	Janek	George	(757) 201-7135	george.a.janek@usace.army.mil
VHB	Frye	Chris	(757) 503-3796	cfrye@vhb.com
VMRC	Lay	Allison	(757) 247-2254	allison.lay@mrc.virginia.gov
HRCP	Barrier	David	(514) 663-9198	david.barrier@vinci-construction.com
	Martin	Jose		
HRCP	Alos	Ignacio	(404) 702-1030	jimartinalosb@dragados-usa.com
HRCP	Vazelle	Solene	(757) 933-0878	solene.vazelle@vinci-construction.com
I-64 DJV	Field ^{/1}	David	(371) 212-9332	david.field@mottmac.com
I-64 DJV	Gaffney	Doug	(856) 924-3363	douglas.gaffney@mottmac.com
I-64 DJV	Han	Jeffrey	(646) 235-4288	jeffrey.han@hdrinc.com
I-64 DJV	Pico ^{/1}	Tina	732-333-3257	tina.pico@mottmac.com
I-64 DJV	Ryder ^{/1}	Matt	(929) 396-8392	matthew.ryder@mottmac.com
I-64 DJV	Stowe	Angela	845-216-3052	angela.stowe@hdrinc.com
I-64 DJV	Sword	Taylor	(757) 672-4528	taylor.sword@mottmac.com
WRA	Sprenkle	Taylor	804-366-4097	tsprenkle@wrallp.com
NOAA	O'Brien	David	804-684-7828	david.l.obrien@noaa.gov









VIMS	Hein	Emily	804-684-7482	eahein@vims.edu
I-64 DJV	Peabody	John	571-451-0954	john.peabody@mottmac.com
I-64 DJV	Whalon	Valerie		valerie.whalon@hdrinc.com
VHB	Murray	Sean		seanmurray@vhb.com
WRA	Drahos	Emily	804-822-2173	edrahos@wrallp.com
I-64 DJV	Benson ^{/1}	Craig		Craig.benson@mottmac.com

^{/1} On phone

Meeting Notes:

Monthly update on progress toward the major permits required for the HRBT Expansion Project

No.	Description	Action
1.	Welcome and Introductions	
	DG began the meeting with introductions and the agenda of the meeting. Additional detail will be provided on two topics during this meeting: Dredging and the Habitat Condition Assessment (HCA)	
2.	Schedule of Major Permits	
a	NWP6 for supplemental borings - Submitted May 24, 2019 O USACE RFI response sent June 7, 2019 O VMRC Pending. AL stated that no public notice would be required O USCG response pending	
b	VPDES for Water Treatment Plant (WTP) discharge - Pre-App Meeting – Week of Aug 5 th O Scheduled for August 6, 2019 DEQ agreed - Submit Application to VDEQ with available analyticals – Sept. 9th	DJV to get invite out and hold the date for this pre-app meeting
С	Construction General Permit - Progressing the Application for VDOT Self Certification (South Island - 1 st Phase) – Sept 4 th .	
d	USCG Bridge Permit - USCG coordination initiated June 2019	
е	Joint Permit Application - Pre-app meeting planned for July 10– outlined, where the project is walked through entirely. VDEQ recommended that all commenting agencies, including Cities of Norfolk and Hampton, be invited.	









No.	Description	Action
	 Focus on impact areas, and regulatory areas and have a more detailed discussion Discussed supplemental meetings to support the JPA Draft page-turn During August Monthly Mtg JPA submission ~August 30th JPA post submission follow up Sept (date TBD) Anticipate USACE Public Notice ~ Sept. 28th Some questions – GJ what percent design goes out with JPA – DG responded that for design elements related to the permits, it will be approximately 65%. GJ asked if there will be substantial change after 65% ans. DG responded No, and that efforts are continuing to reduce the foot print. JM – Means and methods are frozen. 	
3.	Dredging	
a.	Footprints and volumes	
	Slide 4 (presentation attached) – depicts North Island expansion – dredging planned for approximately 19 ac. AL stated that clean sand dredged at North Island might need to go to a local beach for nourishment. <i>Post meeting note: AL provided language from Virginia Code 10.1-704.</i>	
	Slide 5 – South Island – volume range discussed - the range is due to dredge depth which is related to geotechnical stability issues, and potential debris (former rip rap, or other sediments not suitable for base)	
	Jeff Hannah - DEQ (JH) asked if this was the material from South Island for fill. DG responded No, the potential fill material is coming from the tri-cell area (area to be excavated for placement of the TBM and entrance).	
	Slide 6 showed the planned areas requiring dredging for access of vessels adjacent to the south trestle alignment from South Island to Willoughby spit. (red areas of shallow water based on bathy survey) that will require removal so to allow vessel access in and adjacent to where the new trestles are to be constructed. AL, JH and GJ stated that dredging of a mud flat at Willoughby spit would be considered a permanent impact.	
	Both VDEQ and USACE stated the importance of not modifying the permits post-issuance to avoid delays in the project schedule.	
b.	Sampling and Analysis Plan	
	Slides 7 – 11 illustrated the location of supplemental borings being slightly moved in response to the bathymetric survey. No increase in number of borings, just the location moved slightly and within the	









No.	Description	Action
	LOD. The location move was to further facilitate sampling of material to be dredged so that this material can be characterized for its determination/ disposal/ reuse – depending on results.	
	The number of planned environmental borings for each zone to characterize the material was presented.	
c.	DMMP	
	AL asked if dredge material is expected to be clean sand? Any clean sand should be considered for beach nourishment. JM responded that if material can be reused, the project would like to reuse it on the project. If it has to go elsewhere, then material may need to be stockpiled for a while. AL- there is a VMRC regulation for clean sand to be used on public beaches.	
	Area to be dredged around Willoughby Spit - Jeff H commented that section 106 coordination may come into play. SS responded that these specific wrecks were identified during the NEPA process, and have been included in the Programmatic Agreement.	
4.	Habitat Condition Assessment (HCA) and Mitigation	
a.	Impacts	
	Slide 11 - presented table of permanent impacts and the difference between those that were anticipated in the EA June 2018 versus those that are envisioned by the Design June of 2019. The current design has resulted in an approximate 90% reduction.	
	The majority of the reduction is due to the use of a bored tunnel vs Immersed Tube Tunnel (ITT).	
	Pile footprints are being looked at.	
	Any mud flat dredged (area near Willoughby spit) would be considered a permanent impact.	
	Slide 12 – Open Water Permanent Impacts. Proposed impact areas based on water depth were described for use in the HCA and compensatory mitigation	
	Slide 13 – Impacts at Mallory Street were reviewed. GJ noted that mitigation area here has higher (double the standard) ratios, right now at 2:1 for emergent wetland impacts and 3:1 for any scrub-shrub impacts, since it is a mitigation site. HRCP is continuing to refine the geometry at this location.	









No.	Description	Action
	Slide 17 Willoughby (east) - there is some roadway widening which results in an extension of the toe of slope into the Monkey Bottoms area.	
	GJ – this was an area of prior mitigation site, that will be a higher ratio for mitigation. Same ratios discussed under Slide 13 above.	
	Also discussed some tree cutting in this area.	
	Slide 19 - Mason Creek area. There was a comment on extent of noise barrier – permanent impact.	
	Slide 20 – Table summary of extended temporary impacts >12months was provided. Extended temporary trestle impacts are based on the area of trestle deck. GJ stated that any impacts greater than 12 months may be considered permanent from a mitigation perspective by the Corps. Shading impacts are also under consideration.	
	Slide 21 – Temporary Extended Impacts, along the North Trestle presented. AL commented that if there is an SAV impact – please calculate the area separately. VIMS said yes this will have to be included, also height of trestle, and shading impact needs to be considered.	
	GJ requested that the environmental team think about restoration for impacts greater than 12 months. Restoration/ mitigation may require monitoring. AS stated that SAV shading area is about ½ acre.	
	GJ stated that USACE does not regulate shading.	
	The question of determination for extended vs permanent defines the need of whether mitigation /restoration requirements are applicable.	
	Slide 24 presented the need for, and use of Jump trestles which have temporary impacts less than 2 months	
b.	Shellfish	
	Slide 25 indicated no evidence of widespread occurrence of oysters {[slide source – VIMS, HRBT Shellfish Survey Fall 2018}	
	VIMS commented that another concern is clams in areas of island and dredging – the project might need mitigation for clams. Post meeting note: AL stated that in the past this mitigation has been a replacement rate of 1.3:1 based on the densities found in the most recent clam survey. This mitigation has been achieved in the past by purchasing chowder clams and placing them on to a public clam bed site. VMRC will consider requiring a similar mitigation for impacts associated with this project as well.	VMRC/VIMS









No.	Description	Action
	Clide 2C devices devices devices along the alignment of the LIDRT	
	Slide 26 depicts density of clams along the alignment of the HRBT. This data is also from the VIMS HRBT Shellfish Survey Fall 2018.	
	Noted density along the alignment is low and lacking in small (young) clams. Currently the project is not considering mitigation for these.	
	EH stated that she will go back and check.	
	JD stated that the DJV will calculate the density of clams in the impact footprints.	I64-DJV
C.	Anadromous Fish	
	Slide 27 – Atlantic Sturgeon detections in Hampton Roads Phase II VDOT study. Noted importance as a migration corridor, no evidence of staging area for feeding habitats for subadults, adults, residence time short (in hours) so the project is not considering any TOY restrictions. DG added that there is no construction work in the channel, which is the preferred transit corridor for sturgeon.	
	EH requested more information on the noise impacts to help determine status.	
	JD pointed out that DGIF guidelines (July 2018) indicate no TOYR below RT 17 crossing.	
	DJV is currently working on finalizing zones of influence (ZOI) for pile driving for sturgeon, marine mammals and turtles.	HRCP
5.	Comments, Questions, Next Steps	
	Slide 29 – Presented the proposed JPA Approval schedule with the target date of issued permits to HRCP in April 2020 to support inwater construction. JM indicated that our goal is to reduce RFIs during the JPA review period.	
	GJ suggested that adjacent property owners will likely have comment.	
	Need to make sure HCA due diligence on mitigation is done, GJ anticipates a lot of comment from the public. The project will have to address comments. HRCP will be involved in helping government respond to comments. JM asked that HRCP be copied on the comment when received.	
	GJ highlighted that if the level of comments received reaches a certain point, a public hearing may be necessary.	
	JH DEQ – there is notification for 1/4mile upstream and downstream property owners bounding in tidal areas, and ½ mile in non-tidal areas downstream. There will be coordination of different agencies, VDH,	










No.	Description	Action
	DGIF, DEQ etc. VMRC notification is within 500 feet of the water (AL to confirm). JH (VDEQ) suggested that the HRCP team conducts the property owner research and provides the mailing labels to VDEQ to expedite the notification process. DEQ also recommended that VDOT/HRCP conducts public outreach and document those efforts.	HRCP/VDOT
	JW described the needs for the VPDES pre-app meeting: Conceptual design, discharge rates, thermal discharges and outfall locations.	
	GJ suggested Aug meeting approximately 2-weeks before submittal (week of Aug 11) – Agree to Aug 20^{th} 10-12 Pre-app for JPA, invite to also go to others specifically, Steve Powell (for Section 408) definitely.	
	3-weeks after submittal, need to set some dates for meetings, for JPA finalization and follow up.	
	End of Agency meeting 2:06 pm.	









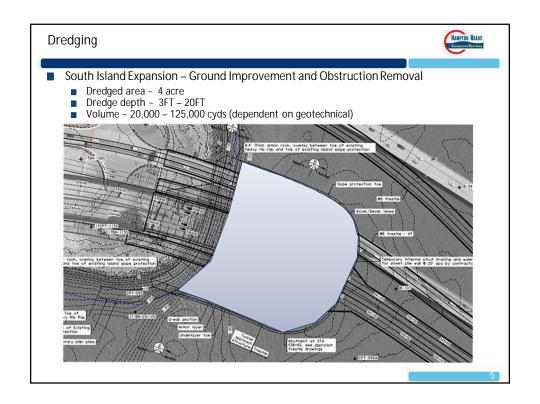
Schedule of Major Permits




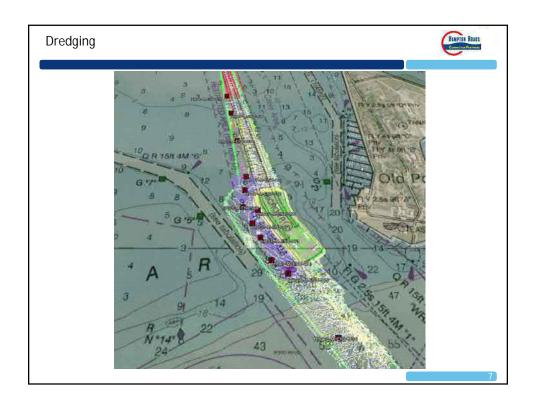
- NWP6
 - Submitted May 24th
 - USACE RFI Response June 7th
 - VMRC Pending
 - USCG Pending
- VPDES for Water Treatment Plant (WTP) Discharge
 - Pre-App Meeting week of August 5th
 - Submit Application to VDEQ with available analyticals September 9th
- - Progressing the Application for VDOT Self Certification (South Island 1st Phase) September
- **USCG Bridge Permit**
 - USCG Coordination June 2019
- JPA
 - Pre-App Meeting July 10th
 - Draft Page Turn August Monthly Meeting (date TBD)
 - JPA Submission August 30th
 - JPA Post-Submission Follow-up September (date TBD)
 - Anticipated USACE Public Notice September 28th

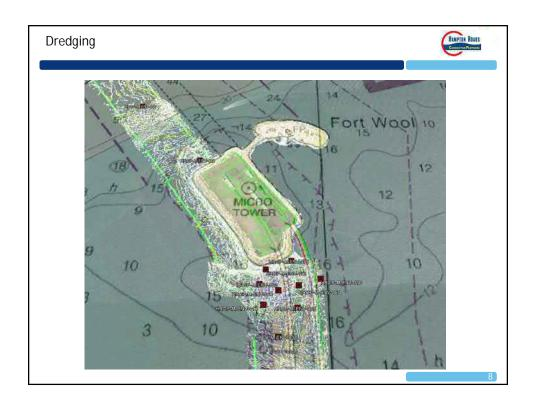
Dredging North Island Expansion – Ground improvement and obstruction removal Dredged area ~19 acre Depth ~ 3 FT Volume ~95,000 cyds

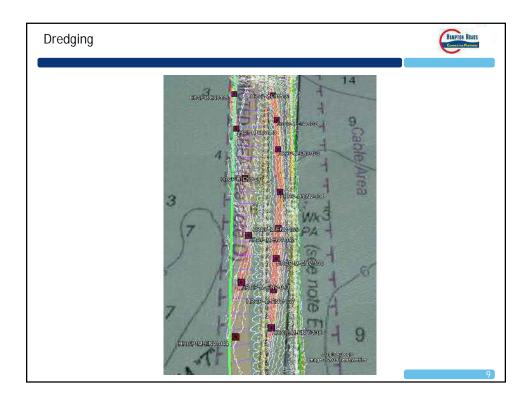
102 of 560

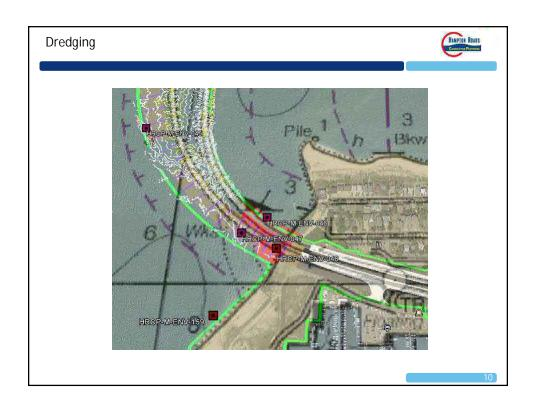












Permanent Impacts (~90% Reduction)



Resources	EA June 2018 (acres)	Design June 28, 2019* (acres)
Estuarine Subtidal Open Water*	233	19.6
Estuarine Intertidal Emergent Marsh*	F /	0.7
Estuarine Intertidal Scrub Shrub	5.6	0.1
Estuarine Intertidal Reef		0
Estuarine Intertidal Unconsolidated Shore Sand*	6.8	1.6
Estuarine Intertidal Unconsolidated Shore Mud		0
Jurisdictional Ditch	0.1	<0.01
Palustine Emergent		1.0
Palustrine Forested	2.2	0.5
Palustrine Scrub Shrub		0.7
Palustrine Unconsolidated Bottom	1.1	0.2
Non-Tidal Open Water	0.8	0
Total	249.6	24.4
Lower Perrenial, Riverine	20 Linear Foot	<0.01
Intermittent, Riverine	39 Linear Feet	0

*Permanent trestle impact based on pile footprints Shading impacts are under consideration

Open Water Permanent Impacts




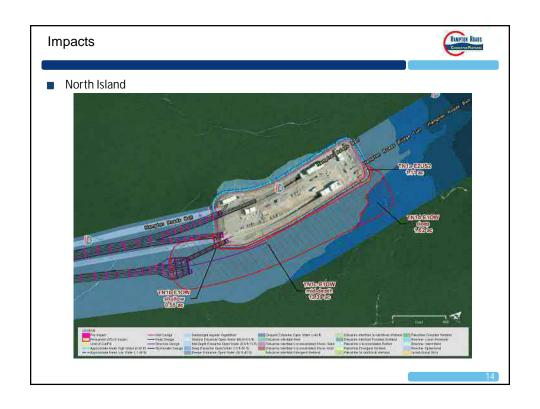
Open Water Resources ¹	Total (acres)
Shallow (photic zone): < 6.6ft ²	1.02
Mid-Depth: 6.6ft – 15ft	13.97
Deep: 15ft – 30ft	4.50
Deeper: 30ft – 45ft	0.07
Deepest: >45ft	0

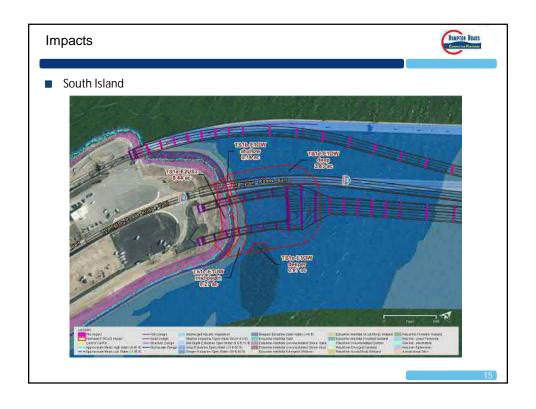
¹Permanent trestle impact based on pile footprints

https://www.vims.edu/ccrm/research/ecology/coastal%20habitats/index.php)

² Photic zone of shallow water <2m (VIMS Center for Coastal Resources Management:

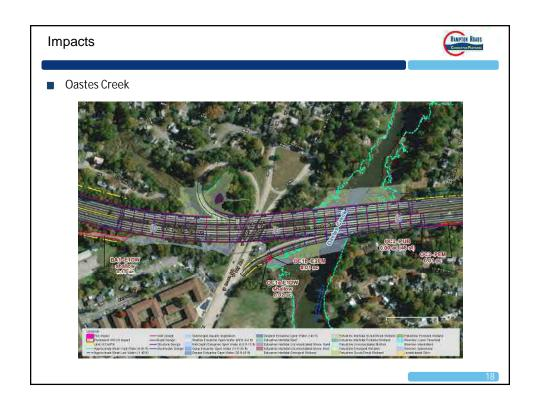






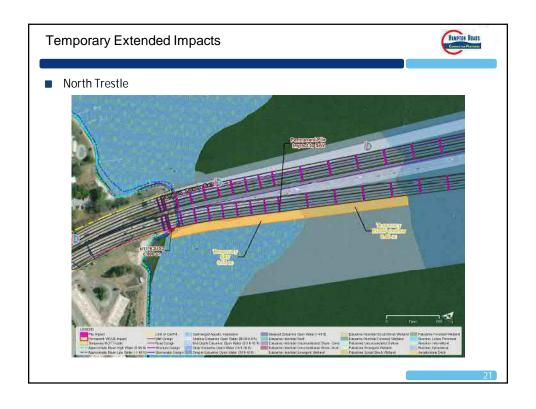


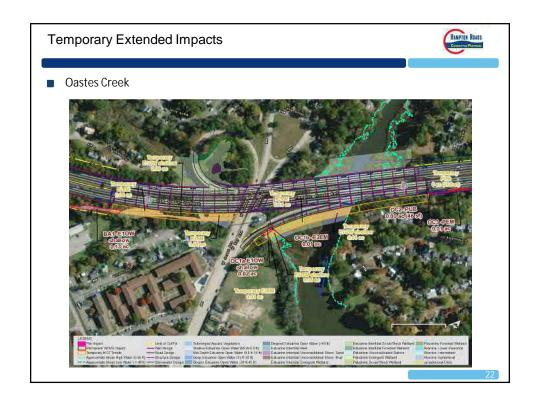




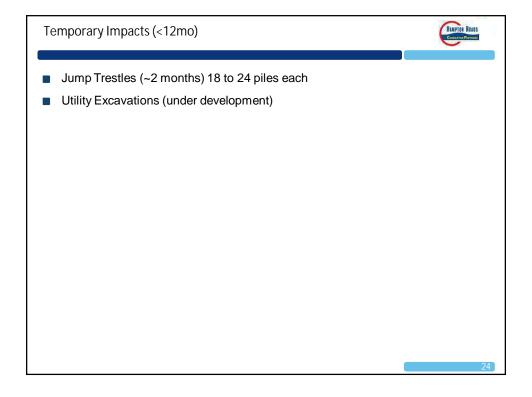


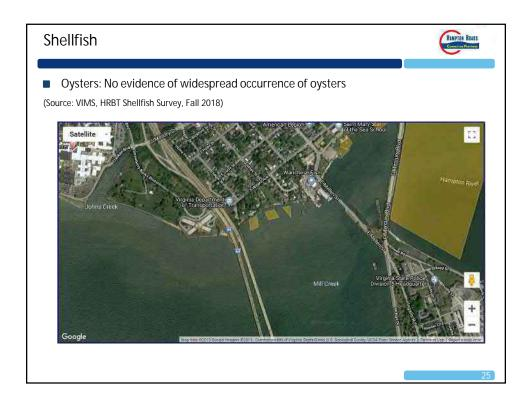
Resources	Extended Temporary Impacts (acres)
Estuarine Subtidal Open Water deep	0.68
Estuarine Subtidal Open Water mid-depth	1.78
Estuarine Subtidal Open Water shallow	3.35
Estuarine Intertidal Emergent Marsh	0.55
Estuarine Intertidal Scrub Shrub	0.00
Estuarine Intertidal Unconsolidated Shore Sand	0.53
Palustrine Forested Palustrine Forested	0.01
Palustrine Unconsolidated Bottom	0.01
Grand Total	6.92

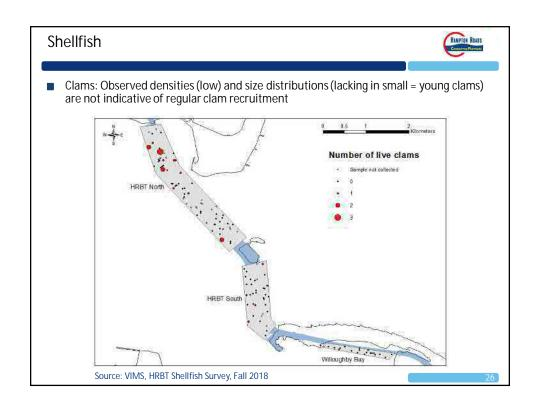












Anadromous Fish



- Atlantic Sturgeon detections in Hampton Roads Phase II VDOT Study
 - Important as a migration corridor during Spring and late Fall/early Winter for adults and subadults
 - No evidence of important staging or feeding habitats for sub-adults or adults
 - Residence (linger) times by individual adults and sub-adults are short (hours rather than days or weeks)
 - Short linger-times should correlate with a lower risk of adverse impacts
 - Unlikely potential that juveniles overwinter in the study area


	Number of Fish Detected at Receiver		Total Hours at Receiver		Average Hours Fish Spent Receiver	
Receiver ID	Subadults	Adults	Subadults	Adults	Subadults	Adults
1	0	0	0	0	0	0
2	5	0	7	0	1.4	0
3	6	6	8	8	1.3	1.3
4	17	67	42	346	2.4	5.1, 3*
5	13	82	20	191	1.5	2.3
6	0	0	0	0	0	0
7	0	7	0	8	0	1.1
8	0	1	0	2	0	2
9	0	0	0	0	0	0

Source: Balazik and Garman, May 2019 Draft

27

Anadromous Fish DGIF TOYR Guidelines (July 2018): No TOYR below Route 17 Finalizing zones of influence Atlantic Sturgeon detections in Hampton Roads Phase II VDOT Study Source: Balazik and Garman, May 2019 Draft

JPA Approval Schedule JPA Pre-App Meeting – July 10th ■ Draft Page Turn – August Monthly Meeting (date - TBD) ■ JPA Submission – August 30th ■ JPA Post-Submission Follow-up – September (date – TBD) Anticipated USACE Public Notice – September 28th ■ RFI Resolution – 2-3 months Draft Permit ■ VMRC/DEQ/VPDES Public Notices Permit to HRCP April 2020









Meeting Pile Driving/ Impacts to

Title: **Aquatic Species**

Double Tree Hotel Norfolk Meeting Location

VA

Meeting

Date: 6/28/19

HRBT - Attendance Sheet

					Pres
Company	Last Name	First Name	Phone Number	E-mail Address	ent
VDOT	Murray	Sean		seanmurray@vhb.com	XX
VDOT	Reilly	Peter	(757) 323-3307	peter.reilly@vdot.virginia.gov	XX
VDOT	Smizik	Scott	(804) 371-4082	scott.smizik@VDOT.virginia.gov	XX
VDOT	Utterback	James	(757) 802-0005	james.utterback@VDOT.virginia.gov	XX
DEQ	Hannah	Jeff	(757) 518-2146	jeffrey.hannah@deq.virginia.gov	XX
DEQ	Weyland	Janet	(757) 518-2151	janet.weyland@deq.virginia.gov	XX
FHWA	Sundra	Ed	(804) 775-3357	ed.sundra@dot.gov	XX
Stantec	Hawley	Brian	(540) 908-5528	brian.hawley@stantec.com	XX
USACE	Janek	George	(757) 201-7135	george.a.janek@usace.army.mil	XX
VHB	Frye	Chris	(757) 503-3796	cfrye@vhb.com	XX
VMRC	Lay	Allison	(757) 247-2254	allison.lay@mrc.virginia.gov	XX
HRCP	Barrier	David	(514) 663-9198	david.barrier@vinci-construction.com	XX
HRCP	Martin Alos	Jose Ignacio	(404) 702-1030	jimartinalosb@dragados-usa.com	XX
HRCP	Vazelle	Solene	(757) 933-0878	solene.vazelle@vinci-construction.com	XX
I-64 DJV	Field	David	(371) 212-9332	david.field@mottmac.com	XX
I-64 DJV	Gaffney	Doug	(856) 924-3363	douglas.gaffney@mottmac.com	XX
I-64 DJV	Han	Jeffrey	(646) 235-4288	jeffrey.han@hdrinc.com	XX
I-64 DJV	Stowe	Angela	845-216-3052	angela.stowe@hdrinc.com	XX
I-64 DJV	Sultan	Nels	(206) 450-2620	nels.sultan@mottmac.com	XX
I-64 DJV	Peabody	John		john.peabody@mottmac.com	XX
I-64 DJV	Sword	Taylor	(757) 672-4528	taylor.sword@mottmac.com	XX
I-64 DJV	Whalon	Valerie		Valerie.whalon@hdrinc.com	XX
WRA	Sprenkle	Taylor	804-366-4097	tsprenkle@wrallp.com	XX
WRA	Drahos	Emily		edrahos@wrallp.com	XX
NOAA	Obrien	David	804-684-7828	david.l.obrien@noaa.gov	XX
VIMS	Hein	Emily	804-684-7482	eahein@vims.edu	XX
	Hopper	Brian		on phone	XX
	Speckman	Susan		on phone	XX
NOAA	Pauline	Robert		on phone	XX



Agenda



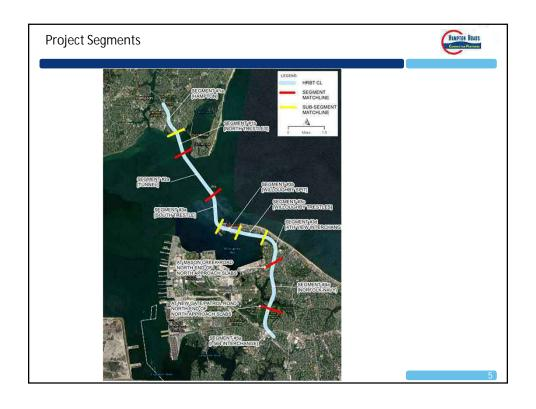
- Introduction
- Overview of Hampton Roads Bridge-Tunnel (HRBT) construction
- Pile Driving Activities
 - Temporary Platforms
 - Temporary Construction Trestles
 - MOT Trestles
 - Permanent Trestles
 - South Island Expansion
 - North Island Expansion
- Protected species with the potential to occur at the site
 - Marine Mammals (MMPA)
 - ESA-listed Species
- LOA vs IHA
 - Separate the temporary dock and jet grout trestle for the tunnel boring machine under an IHA
 - Remainder of the project components under an LOA
- Avoidance and minimization measures
- Additional Issues/Questions

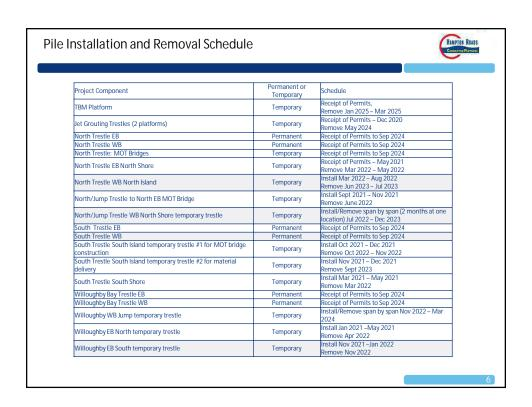
Purpose of Meeting





- Provide an overview of the HRBT Expansion Project pile driving plan and schedule
- Present the approach to incidental take (MMPA and ESA Section 7)
- Gain concurrence on approach
- Receive technical advice on issues of concern related to marine mammals and ESA-listed species

Introduction









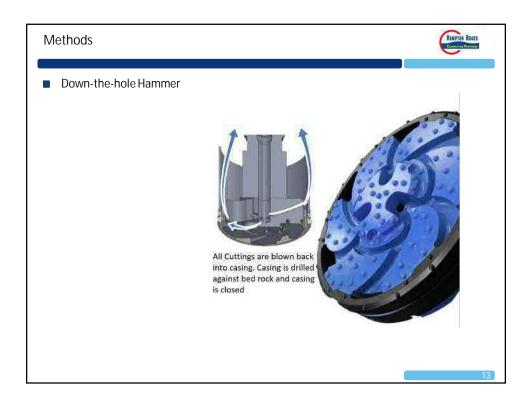


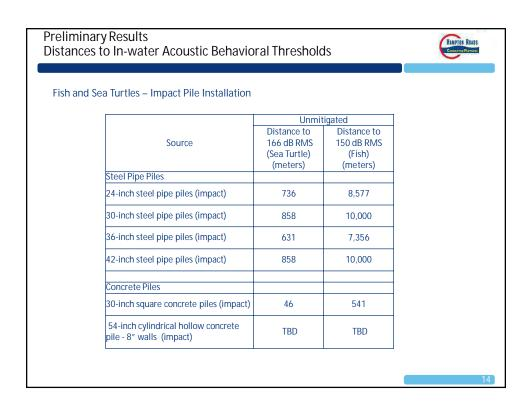
	Source Level
Steel Pipe Piles	(RMS)
24-inch steel pipe piles (vibratory)	155
24-inch steel pipe piles (impact)	194
30-inch steel pipe piles (vibratory)	175
30-inch steel pipe piles (impact)	195
36-inch steel pipe piles (vibratory)	175
36-inch steel pipe piles (impact)	193
42-inch steel pipe piles (vibratory)	175
42-inch steel pipe piles (impact)	195
Down-the-hole hammer	166
Concrete Piles	
30-inch square concrete piles (vibratory)	174
30-inch square concrete piles (impact)	176
54-inch cylindrical hollow concrete pile (vibratory)	TBD
54-inch cylindrical hollow concrete pile (impact)	TBD
Steel Sheet Piles	
24-inch AZ steel sheet (vibratory)	159







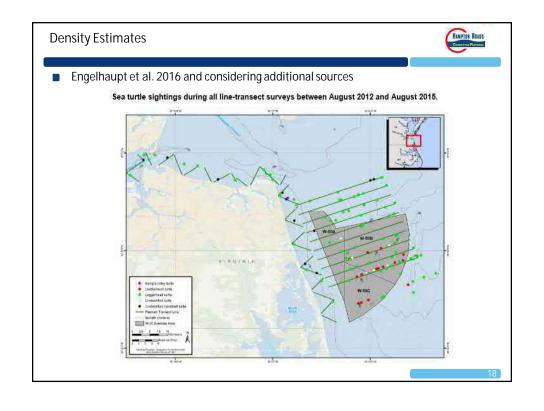


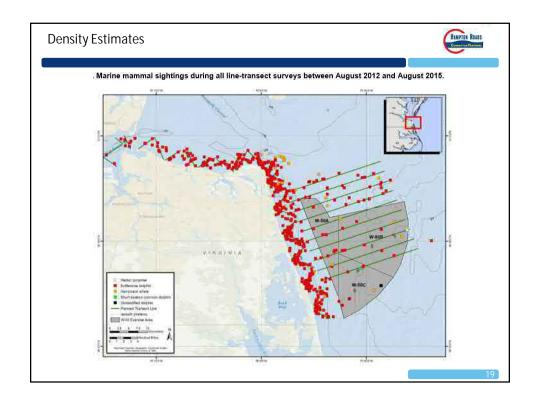



nces to In-water Acoustic Behavioral	7711 03110103		
Fish and Sea Turtles– Vibratory Pile Installatio	on		
	Unmi	tigated	
Source	Distance to 166 dB RMS (Sea Turtle) (meters)	Distance to 150 dB RMS (Fish) (meters)	
Steel Pipe Piles	((222 5)	
30-inch steel pipe piles (vibratory)	40	464	
36-inch steel pipe piles (vibratory)	40	464	
42-inch steel pipe piles (vibratory)	40	464	
54-inch steel pipe piles (vibratory)	18	215	
Concrete Piles			
30-inch square concrete piles (vibratory)	34	398	
54-inch cylindrical hollow concrete pile - 8" walls (vibratory)			
Steel Sheet Piles			
24-inch AZ steel sheet (vibratory)	4	44	

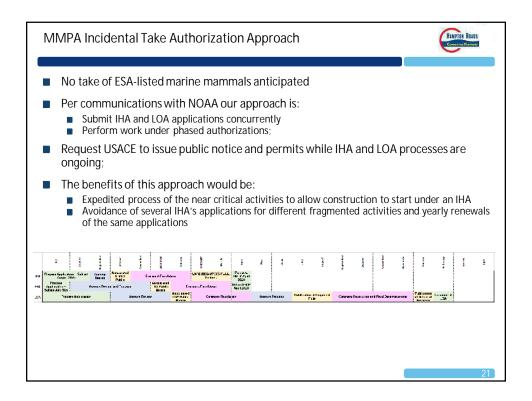
arine Mammal – Impact Pile Installation		
	Unmitigated	
Source	Distance to 160 dB RMS (Cetacean/Pinniped - Impulse) (meters)	
Steel Pipe Piles		
24-inch steel pipe piles (impact)	1,848	
30-inch steel pipe piles (impact)	2,154	
36-inch steel pipe piles (impact)	1,585	
42-inch steel pipe piles (impact)	2,154	
Concrete Piles		
30-inch square concrete piles (impact)	117	
54-inch cylindrical hollow concrete pile (impact)	TDB	

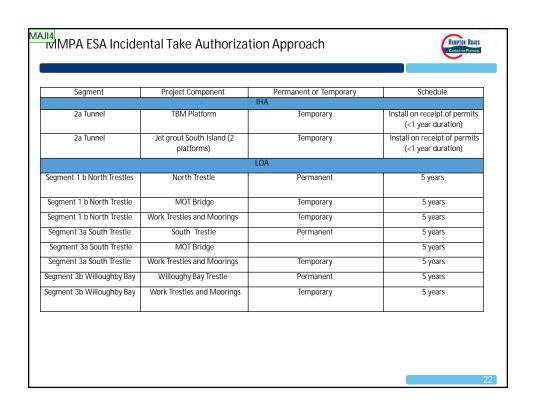
Species/Stock Occurrence in Project Area Humpback whale (Megaptera novaeangliae) Gulf of Maine Species/DPS Occurrence in Project Area Year-Round Bottlenose dolphin (Tursiops truncatus) estern North Atlantic Offshore: Western North Atlantic Northern Migratory Coastal: Western North Atlantic Southern Migratory Coastal: Western North Atlantic Southern Migratory Coastal Bottlenose dolphin (Tursiops truncatus) Bottlenose dolphin (Tursiops truncatus) Bottlenose dolphin (Tursiops truncatus) Northern North Carolina Estuarine System Harbor porpoise (Phocoena phocoena) Gulf of Maine-Bay of Fundy Harbor seal (Phoca vitulina) Western North Atlantic Winter-Spring Green sea turtle (Chelonia mydas) North Atlantic DPS Spring-Fall Kemp's ridley sea turtle (Lepidochelys kempii) Spring-Fall Lattherback sea turtle (Dermochelys coriacea) Spring-Fall Atlantic Sturgeon (Acipenser oxyrinchus oxyrinchus) Oxyrinchus New York Bight DPS, Chesapeake Bay DPS, South Atlantic and Carolina DPS, Gulf of Maine DPS Spring-Fall Atlantic Sturgeon (Acipenser oxyrinchus oxyrinchus) Oxyrinchus New York Bight DPS, Chesapeake Bay DPS, South Atlantic and Carolina DPS, Gulf of Maine DPS	Cetaceans and Pinniped		Sea Turtles and Fish	
Bottlenose dolphin (Tursiops truncatus) estern North Atlantic Offshore; Western North Atlantic Northern Migratory Coastal; Western North Atlantic Southern Migratory Coastal Bottlenose dolphin (Tursiops truncatus) Northern Migratory Coastal; Western North Atlantic Southern Migratory Coastal Bottlenose dolphin (Tursiops truncatus) Northern North Carolina Estuarine System Harbor porpoise (Phocoena phocoena) Gulf of Maine-Bay of Fundy Harbor seal (Phoca vitulina) Western North Atlantic Winter-Spring	Species/Stock		Species/DPS	
Bottlenose dolphin (Tursiops truncatus) estern North Atlantic Offshore; Western North Atlantic Northern Migratory Coastal; Western North Atlantic Southern Migratory Coastal Bottlenose dolphin (Tursiops truncatus) Northern North Carolina Estuarine System Harbor porpoise (Phocoena phocoena) Gulf of Maine-Bay of Fundy Harbor seal (Phoca vitulina) Western North Atlantic Gray seal (Halichoerus grypus atlantica) Minter Spring Minter Spring Minter Spring Winter Spring	Humpback whale (Megaptera novaeangliae) Gulf of Maine	Year-Round		Spring–Fall
Atlantic Northern Migratory Coastal; Western North Atlantic Southern Migratory Coastal Bottlenose dolphin (Tursiops truncatus) Northern North Carolina Estuarine System Harbor porpoise (Phocoena phocoena) Gulf of Maine-Bay of Fundy Harbor seal (Phoca vitulina) Western North Atlantic Gray seal (Halichoerus grypus atlantica) Spring-Fall Leatherback sea turtle (Dermochelys coriacea) Spring-Fall Atlantic Sturgeon (Acipenser oxyrinchus oxyrinchus) New York Bight DPS, Chesapeake Bay DPS, South Atlantic and Carolina DPS, Gulf of Maine DPS Spring-Fall Leatherback sea turtle (Dermochelys coriacea) Spring-Fall Atlantic Sturgeon (Acipenser oxyrinchus oxyrinchus) New York Bight DPS, Chesapeake Bay DPS, South Atlantic and Carolina DPS, Gulf of Maine DPS				Spring–Fall
Bottlenose dolphin (Tursiops truncatus) Northern North Carolina Estuarine System Harbor porpoise (Phocoena phocoena) Gulf of Maine-Bay of Fundy Harbor seal (Phoca vitulina) Western North Atlantic Gray seal (Halichoerus grypus atlantica) Winter-Spring Winter-Spring Winter-Spring Winter-Spring Winter-Spring	Atlantic Northern Migratory Coastal; Western	Spring–Fall	Kemp's ridley sea turtle (Lepidochelys kempii)	Spring–Fall
Northern North Carolina Estuarine System Harbor porpoise (Phocoena phocoena) Gulf of Maine-Bay of Fundy Harbor seal (Phoca vitulina) Western North Atlantic Gray seal (Halichoerus grypus atlantica) Summer-Hall Winter-Spring Winter-Spring Winter-Spring Winter-Spring Winter-Spring Winter-Spring Winter-Spring Winter-Spring	Rottlenose dolphin (Tursions truncatus)		Leatherback sea turtle (Dermochelys coriacea)	Spring–Fall
Harbor porpoise (Phocoena phocoena) Gulf of Maine-Bay of Fundy Harbor seal (Phoca vitulina) Western North Atlantic Gray seal (Halichoerus grypus atlantica) Winter-Spring Winter-Spring Winter-Spring Winter-Spring Winter-Spring		Summer–Fall		
Harbor seal (Phoca vitulina) Western North Atlantic Gray seal (Halichoerus grypus atlantica) Winter-Spring Winter-Spring		Winter-Spring	New York Bight DPS, Chesapeake Bay DPS,	Spring and Fall
		Winter-Spring		
Visitori No tri Attantio	Gray seal (Halichoerus grypus atlantica) Western North Atlantic	Winter–Spring		



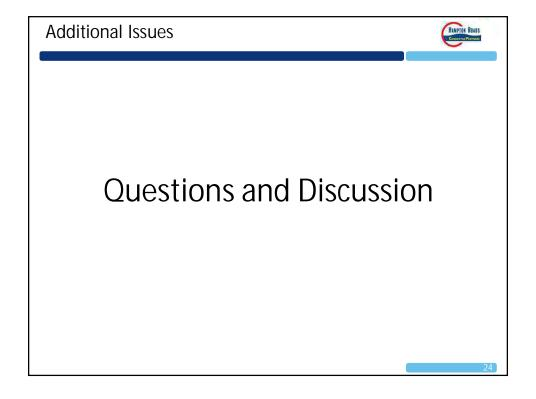








Summary ■ IHA – Critical path and other work beginning April 2020 to LOA Issuance LOA – Remaining permanent work through temporary work removal in 2025 Underwater noise mitigation under consideration Ramp up / soft start process Hammer cushion / cushion block Unconfined bubble curtains Protected species observers ■ Pile template spuds (set and remove) – de minimis









Meeting Summary

Project: I-64 Hampton Roads Bridge-Tunnel Expansion

Meeting Title: JPA Pre-application Meeting

Date: July 10, 2019

DoubleTree Inn, Norfolk VA.

Location:

1500 N. Military Highway, Norfolk VA 23502

Attendees:

	Last	First		
Company	Name	Name	Phone Number	E-mail Address
VDOT	Smizik	Scott	(804) 371-4082	scott.smizik@VDOT.virginia.gov
VDOT	Utterback	James	(757) 802-0005	james.utterback@VDOT.virginia.gov
DEQ	Hannah	Jeff	(757) 518-2146	jeffrey.hannah@deq.virginia.gov
DEQ	Weyland	Janet	(757) 518-2151	janet.weyland@deq.virginia.gov
DEQ	Woodruff	Melinda	(757) 518-2174	melinda.woodruff@deq.virginia.gov
HRCP	Rogerson	Jeff		jrogerson@flatironcorp.com
VHB	Blossom	Kim	(757) 509-0736	kblossom@vhb.com
Stantec	Hawley	Brian	(540) 908-5528	brian.hawley@stantec.com
USACE	Janek	George	(757) 201-7135	george.a.janek@usace.army.mil
VHB	Frye	Chris	(757) 503-3796	cfrye@vhb.com
VMRC	Lay	Allison	(757) 247-2254	allison.lay@mrc.virginia.gov
HRCP	Barrier	David	(514) 663-9198	david.barrier@vinci-construction.com
	Martin	Jose		
HRCP	Alos	Ignacio	(404) 702-1030	jimartinalosb@dragados-usa.com
HRCP	Vazelle	Solene	(757) 933-0878	solene.vazelle@vinci-construction.com
I-64 DJV	Duschang	John	(845) 596-7953	john.duschang@hdrinc.com
I-64 DJV	Gaffney	Doug	(856) 924-3363	douglas.gaffney@mottmac.com
I-64 DJV	Han	Jeffrey	(646) 235-4288	jeffrey.han@hdrinc.com
I-64 DJV	Pico ^{/1}	Tina	732-333-3257	tina.pico@mottmac.com
I-64 DJV	Ryder ^{/1}	Matt	(929) 396-8392	matthew.ryder@mottmac.com
I-64 DJV	Stowe	Angela	845-216-3052	angela.stowe@hdrinc.com
I-64 DJV	Sword	Taylor	(757) 672-4528	taylor.sword@mottmac.com
WRA	Sprenkle	Taylor	804-366-4097	tsprenkle@wrallp.com
VDOT	Reilly	Peter	(757) 323-3307	peter.reilly@vdot.virginia.gov











VIMS	Hein	Emily	804-684-7482	eahein@vims.edu
I-64 DJV	Peabody	John	571-451-0954	john.peabody@mottmac.com
	Castrogiov			
I-64 DJV	anni	Guido	(732) 540-0742	guido.castrogiovanni@mottmac.com
I-64 DJV	Oza	Ceyda	(757)513-8937	ceyda.oza@hdrinc.com
VDOT	Ambrose	Larissa	757-297-6891	larissa.ambrose@vdot.virginia.gov
I-64 DJV	Wageley	Nathan	703-470-2040	nathan.wageley@mottmac.com
I-64 DJV	Sultan	Nels	(206) 450-2620	nels.sultan@mottmac.com
VIMS	Lewis	Cecilia	804-684-7381	cmlewis@vims.edu
VDOT	Deem	Angel	804-371-6756	angle.deem@vdot.virginia.gov
I-64 DJV	Benson ^{/1}	Craig		Craig.benson@mottmac.com

^{/1} On phone

Meeting Notes:

Monthly update on progress toward the major permits required for the HRBT Expansion Project

No.	Description	Action
1.	Welcome and Introductions	
	DG began the meeting with introductions and the agenda of the meeting. Project Segments 1 through 5 were covered showing existing and proposed final conditions. MOT and Jump trestles will be indicated in later slides in the presentation. A drawing set had been provided a week earlier, and hard copies were available at the meeting. This drawing set showed impact areas and design/construction elements.	
2.	Schedule of Major Upcoming Permit activities	
a	Joint Permit Application - VPDES pre-app meeting August 6 - JPA draft page-turn During August Monthly Mtg ~20 Aug - JPA submission ~Aug 30 - Anticipate USACE Public Notice ~ Sept. 15 - JPA post submission follow up ~Sept 26 (30 days after JPA submittal)	
3.	Habitat Condition Assessment (HCA)	
a.	Condition scores for various habitats were proposed (see presentation slides 18 and 19). Scores for fish and protected species were proposed based on level of impact (see presentation slides 20 and 21). The project team stated that they have developed a scoring system that they would distribute for review.	











No.	Description	Action
b.	The proposed Impact Categories include: - Permanent Fill Impact - Permanent Secondary Impact (isolation and/or impoundment from fill) - Permanent Conversion Impact (dredging, shading) - Extended Temporary Impact (> 12 months) - Temporary Impact (≤ 12 months)	
	The potential for two impact scenarios at the South Island approach was discussed due to the geotechnical information not yet available for the ultimate design. Agencies agreed it was OK to present two possible construction techniques as long as the final permanent impact areas are equal. GJ requested that any areas where multiple design options are proposed be specifically called out on the plans.	HRCP
	JH (VDEQ) stated that the DEQ threshold for temporary impacts is 6 months. Since it is anticipated that the proposed temporary structures will not fall into the duration between 6 and 12 months, this definition should not present a change to the project.	HRCP
	At the Monkey Bottom mitigation site, JH and GJ agreed that tree clearing for the Navy should be removed from the HRBT drawings since this is a different project.	
	JH requested that HRCP clearly define the Limit of Disturbance (LOD) on the plans, especially in locations that are very close to regulated areas. JH and others also stated that the LOD should be clearly marked in the field during construction.	
	JH requested a table in the JPA regarding avoidance measures at each impact area.	VDOT
	At Mallory Street culvert leading to wetlands, construction access and temporary impact buffers need to be shown. In general, HRCP should confirm limit of impact taking into account all construction access and temporary pads.	
	In other cases, perimeter control such as silt fence may be inadequate to prevent unintentional impacts. Signage and high visibility fence (e.g. 4-ft orange construction fence or wide yellow and black nylon ribbon) may be required. GJ stated that a 2:1 ratio is appropriate for the emergent wetlands and 3:1 for scrub shrub (double the standard ratio since it is a mitigation site). GJ also encouraged being reasonable in the design and impact limits to allow room for construction access in the form of temporary impacts versus an unintended violation	











occurring in the field that would require an after-the-fact violation and additional mitigative measures. Indicate the boundaries of the two areas on Mallory Street and Monkey Bottom that are impacting the mitigation sites. JH suggested that a declaration of deed may need to be undone. As a VDOT site, it would not typically be deed restricted, but would be recorded in VDOT's tracking system and any impacts would have to be reconciled between VDOT and the USACE/DEQ. SS to investigate. GJ mentioned that the project extends within two HUC's. 4. Extended Impacts a. Extended impacts were tabulated on slide 45 (see attached). - Temporary North Trestle (Slide 47) may have incorrect labelling re: mooring points since this is very shallow water and SAV. EH (VIMS) suggested identifying the best practices to minimize impacts to SAV.	No.	Description	Action	
Monkey Bottom that are impacting the mitigation sites. JH suggested that a declaration of deed may need to be undone. As a VDOT site, it would not typically be deed restricted, but would be recorded in VDOT's tracking system and any impacts would have to be reconciled between VDOT and the USACE/DEQ. SS to investigate. GJ mentioned that the project extends within two HUC's. Extended Impacts a. Extended impacts were tabulated on slide 45 (see attached). - Temporary North Trestle (Slide 47) may have incorrect labelling re: mooring points since this is very shallow water and SAV. EH (VIMS) suggested identifying the best practices to minimize impacts to SAV.		<u> </u>		
GJ mentioned that the project extends within two HUC's. 4. Extended Impacts a. Extended impacts were tabulated on slide 45 (see attached). - Temporary North Trestle (Slide 47) may have incorrect labelling re: mooring points since this is very shallow water and SAV. EH (VIMS) suggested identifying the best practices to minimize impacts to SAV.		Monkey Bottom that are impacting the mitigation sites. JH suggested that a declaration of deed may need to be undone. As a VDOT site, it would not typically be deed restricted, but would be recorded in VDOT's tracking system and any impacts would have to be reconciled between VDOT and the USACE/DEQ. SS to investigate.		
a. Extended impacts were tabulated on slide 45 (see attached). - Temporary North Trestle (Slide 47) may have incorrect labelling re: mooring points since this is very shallow water and SAV. EH (VIMS) suggested identifying the best practices to minimize impacts to SAV.		GJ mentioned that the project extends within two HUC's.		
- Temporary North Trestle (Slide 47) may have incorrect labelling re: mooring points since this is very shallow water and SAV. EH (VIMS) suggested identifying the best practices to minimize impacts to SAV.	4.	Extended Impacts		
labelling re: mooring points since this is very shallow water and SAV. EH (VIMS) suggested identifying the best practices to minimize impacts to SAV.	a.	Extended impacts were tabulated on slide 45 (see attached).		
 Dredge volumes in the vicinity of the south trestle should be "worse case" and include the entire footprint including side slopes. Delineation of the dredge area is fixed in the permit. GJ stated that once permitted, there is no "trading" of impact locations within a sum total of mitigation credits. JH reminded the team of DEQ's "major permit mod" versus "minor permit mod" and that a major mod would require a new public notice, a permit modfication fee, renewed coordination with State and/or Federal agencies, and in some cases, new notifications to landowners. For DEQ, cumulative changes in footprint exceeding ½ acres will require a major permit modification and public notice. AL stated that any clean sand that is dredged needs to be prioritized for use on public beaches, and indicated that both Hampton and Norfolk had needs for beach sand. It can be stockpiled before it is moved to the public beaches. It also does not have a time restriction. Just need to explain in the permit application on means and methods. Needs to be tested and has to be free of contamination. A conversation regarding the concept of temporary or permanent impacts related to dredging was held. Dredging at the north and south islands is accounted for since the footprints are the same as the expansions. Dredging in the waterways to support navigation is "just dredging." One exception is if dredging extends into mud flats as this would be a loss of a habitat type. 		 Temporary North Trestle (Slide 47) may have incorrect labelling re: mooring points since this is very shallow water and SAV. EH (VIMS) suggested identifying the best practices to minimize impacts to SAV. Dredge volumes in the vicinity of the south trestle should be "worse case" and include the entire footprint including side slopes. Delineation of the dredge area is fixed in the permit. GJ stated that once permitted, there is no "trading" of impact locations within a sum total of mitigation credits. JH reminded the team of DEQ's "major permit mod" versus "minor permit mod" and that a major mod would require a new public notice, a permit modification fee, renewed coordination with State and/or Federal agencies, and in some cases, new notifications to landowners. For DEQ, cumulative changes in footprint exceeding % acres will require a major permit modification and public notice. AL stated that any clean sand that is dredged needs to be prioritized for use on public beaches, and indicated that both Hampton and Norfolk had needs for beach sand. It can be stockpiled before it is moved to the public beaches. It also does not have a time restriction. Just need to explain in the permit application on means and methods. Needs to be tested and has to be free of contamination. A conversation regarding the concept of temporary or permanent impacts related to dredging was held. Dredging at the north and south islands is accounted for since the footprints are the same as the expansions. Dredging in the waterways to support navigation is "just dredging." One exception is if dredging extends into mud flats as this would 		











No.	Description	Action
	 GJ/JH – would not expect compensation for construction dredging as there is no permanent conversion. 	
4.	Temporary Impacts	
a.	Piles on the jump trestles needs to be accounted for. GJ stated that dredging impacts are generally considered temporary.	HRCP
b.	Temporary Piles will be vibrated out. Extended piles will need to be cut off 2 to 3-ft below the mud line when removed. This information should be included in the plans to support the 408 determination.	HRCP
5.	EH (VIMS) requested that elutriate testing be conducted on the fines and filter cake during the bench scale testing. This is to replicate what could possibly happen if solids were accidentally released into the James River. Whole effluent toxicity (WET) testing to be completed on the filtrate water. DG reminded all that the Bench Scale testing will not be complete in time for initial submission of the JPA. Results will be provided during the review period. Proposed outfall locations were discussed regarding the VPDES permit application requirements and the project team stated that there would be outfalls on the west side of both the North and South Islands. The TBM slurry treatment plant was discussed in detail.	HRCP
6.	Compensatory Mitigation	
	T Sprenkle (HRCP) identified which mitigation credits were available, which would be coming on line, and a tabulation of potential subaqueous impact areas by water depth. A separate Workshop for mitigation should be scheduled after the HCA is done. This could be a webinar in early August. GJ suggested that the following agencies be invited to the HCA workshop/webinar: VIMS, VMRC, EPA, DEQ, NMFA (Dave O'Brien); EH requested time to review the HCA. GJ requested a transparent and simple mitigation strategy in the JPA package.	
7.	MMPA & ESA: JD described the results of Simplified Attenuation Formula modeling (SAF). This indicated that there would be an open corridor for the transit of anadromous fish during simultaneous pile driving.	











No.	Description	Action
	The next step will be to schedule a meeting with NOAA to gain concurrence as to which model is acceptable for which species. VMRC would like to attend this meeting as well.	HRCP
9.	NHPA Section 106 The baseline assessment on the emancipation oak will be completed before the JPA application and it will be included in the permit. DHR is party to the programmatic agreement. GJ stated that the proposed anchorages need to be addressed in more detail with FHWA. Navigation	HRCP/VDOT
	As a result of the bathymetric survey, some boring locations have	164 DJV
	been moved - these revisions and dredge area updates will be sent to USACE, VMRC and VDEQ soon. Post meeting note: the revised boring locations were sent to agencies on 20 July 2019. DG indicated that the potential mooring areas are also in Baylor grounds. AL (VMRC) indicated that she would investigate the requirements for mooring construction vessels in these areas, and what can be permitted in the Baylor grounds. These locations are not set and HRCP is awaiting input from VMRC on Baylor Grounds and assessing historic property implications before settling on final mooring locations. JH stated that mooring areas need to be shown on the JPA exhibits.	VMRC
	Off-site alternatives will need to be discussed in the JPA and impact calculations and depictions need to be clear.	
10	 Comments/Question HRCP intends to utilize Willoughby Spit as a lay down area and staging area for personnel and small boats. The designs are presently being completed. JG reminded the team that neighbors in the area may comment on the permit application due to previous construction experiences. GJ also commented on the presence of wetlands on the spit. DG stated that all meeting minutes will be submitted as part of the JPA in an appendix. For the avoidance and minimization section of the JPA, HRCP needs to reference the reduction in impacts due to bored tunnel versus immersed tube tunnel. GJ requested the A&M narrative be consolidated to one concise section of the application to avoid having to chase the text throughout the entire document. GJ also suggested the sound mitigation be included in A&M. JH (DEQ) requested mailing labels for all adjacent property owners in specified proximity to tidal in non-tidal wetland and 	











No.	Description	Action
	surface water impact areas as needed for VWP notification	
	requirements.	







Agenda



- 1. HRBT Segments (9:00 9:30am)
- 2. Habitat Assessment and Impacts (9:30 10:15am)

Break (10:15 - 10:30am)

- 3. Compensatory Mitigation (10:30 11:15am)
- 4. VPDES (11:15 11:30)

Lunch (11:30 - 12:15pm)

- 5. MMPA and ESA (12:15 12:45pm)
- 6. NHPA Section 106 (12:45 1:00pm)
- 7. Navigation (1:00 1:30pm)

Comments/Questions (1:30 – 2:00pm)

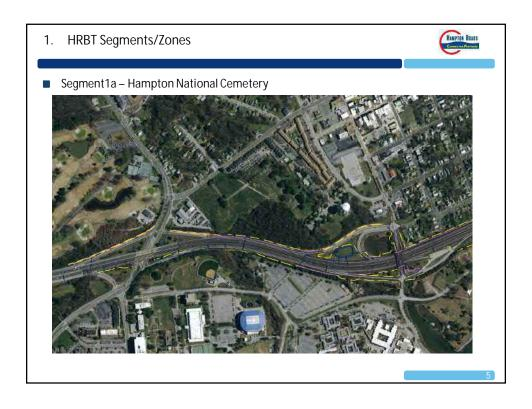
1. HRBT Segments/Zones



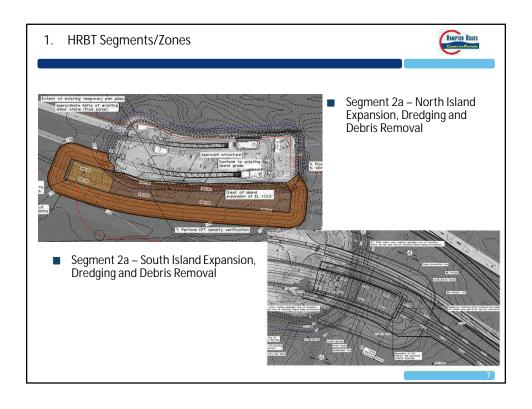
- Project Schedule
- **Permits**
 - VPDES Pre-Application Meeting (VDEQ) August 6th
 - Presubmittal Page Turn August 20, 2019 JPA submission August 30, 2019

 - Anticipated public notice date September 15, 2019
 - JPA Post-Submission Follow-up September 26, 2019
 - Anticipated permit issuance April 2020
- Construction
 - Commence field construction activities scheduled for April 2020
 - Project Completion July 2025


1. HRBT Segments/Zones Construction Areas Tunnels Tunnel Boring ■ Tunnel Portals – South Portal, North Portal Tunnel Approach Structures (TAS) Island Expansions North Island South Island Trestles North Trestle South Trestle Willoughby Bay Bridge Landside Roadway and bridge improvements Roadway widening New bridge abutments Mallory Street Bridge replacement





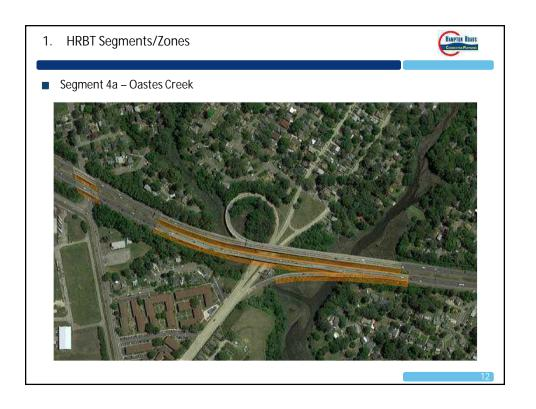


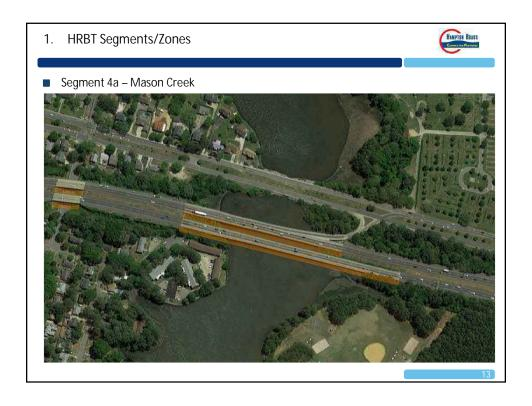


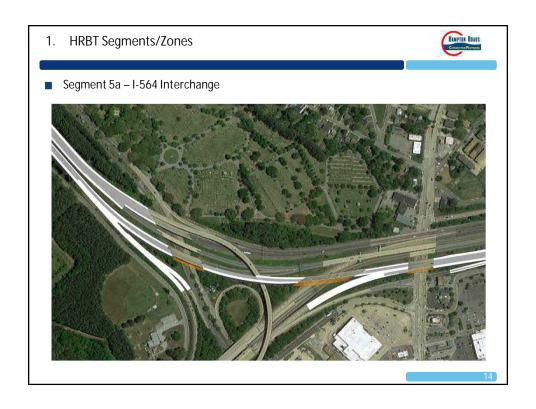


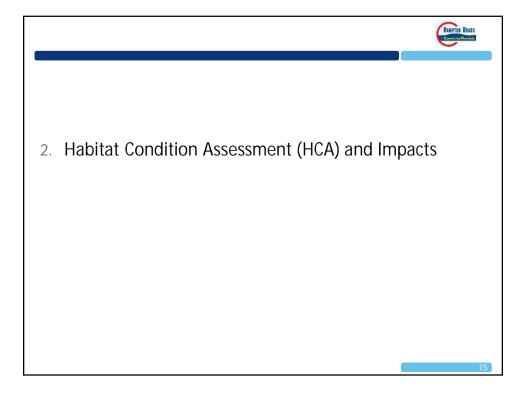












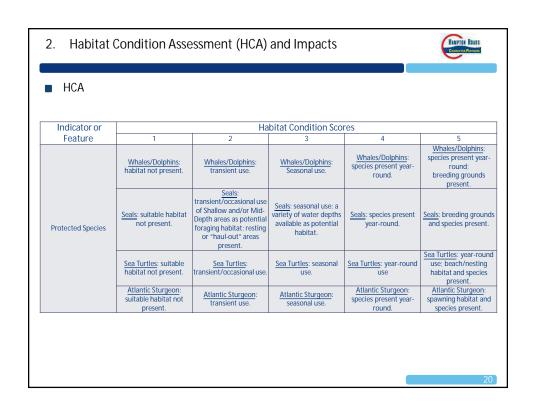




■ HCA					
Indicator or Habitat Condition Scores					
Feature	1	2	3	4	5
Water Quality (based on CBP and VECOS data)	Poor water quality; dissolved oxygen (DO) meets restoration goal up to 50% of the time.	Seasonally low DO; DO meets restoration goal 51 to 75% of the time.	DO usually supports aquatic life year round; DO meets restoration goal 76 to 90% of the time.	DO supports aquatic life year-round; stable foraging habitat; DO meets restoration goal 91 to 99% of the time.	DO supportive of aquati life; DO meets restoration goal 100% o the time (HRBT pre- construction condition)
Shellfish Resources (based on data in VIMS 2018 clam survey)	No shellfish habitat (0 live clams m²); depth >15 ft. and substrate does not support bivalves.	Isolated patches of potential shellfish habitat; No existing or historic shellfish beds; depth <15 feet.	Existing shellfish beds limited or absent (<1 live clams m²); historic record of shellfish beds; depth <15 feet.	Some/moderate shellfish habitat (1-2 live clams m*); known moderately productive existing shellfish beds/reefs; depth <15 ft.	Extensive shellfish habitat (2-3 live clams m²); known highly productive existing shellfish beds/reefs; depth <15 ft.
SAV (based on 2013- 2017 VIMS SAV data)	No suitable SAV habitat present; depth >6.6 feet.	No SAV present; no historic record of SAV; depth <6.6 ft.	No SAV present; historic presence of SAV in area documented; depth <6.6 ft.	Sparse SAV present; depth <6.6 feet.	Stable SAV population present; depth ≤6.6 ft.



Indicator or	Habitat Condition Scores				
Feature	1	2	3	4	5
	General: few or no fish present; present species are irregular transients; habitat does not support fish populations.	General: poor diversity; relatively high abundance of one species; poor habitat for fish populations; population is marginally sustainable	General: moderate diversity and abundance of species; adequate habitat for fish populations.	General: moderate to high diversity of species; high abundance of several species; good habitat for fish populations; stable fish population.	General: high diversity and abundance of species in all seasons excellent habitat for fis populations; stable fis population at carrying capacity for available habitat.
Fish	Anadromous: none present.	Anadromous: historic use; no known current activity.	Anadromous: present during migration season; no known spawning habitat in project area.	Anadromous: present during migration season; opportunistic spawning documented in project area.	Anadromous: present during migration seaso suitable spawning habitat present, documented spawning project area.
	EFH: no EFH species present.	EFH: transient EFH species present.	EFH: Seasonal use by EFH species.	EFH: use by transient/seasonal EFH species.	EFH: EFH species present.
	HAPC: no HAPC present	HAPC: no HAPC Present.	HAPC: no HAPC present.	HAPC: mapped HAPC present in Shallow Water and Mid-Depth Areas	HAPC: mapped HAPC Present in Shallow Wat and Mid-Depth areas



2. Habitat Condition Assessment (HCA) and Impacts



- Proposed Impact Categories:
 - Permanent Fill Impact
 - Permanent Secondary Impact (isolation and/or impoundment from fill)
 - Permanent Conversion Impact (dredging, shading)
 - Extended Temporary Impact (> 12 months)
 - Temporary Impact (≤ 12 months)

2. Habitat Condition Assessment (HCA) and Impacts



Permanent Impacts

Resource	Fills (acres)	Piles (acres)	Shading (acres)
Estuarine Subtidal Open Water (Breakdown provided on following slide)	19.11	0.45	N/A
Estuarine Subtidal Open Water w/ SAV	-	<0.01	0.04
Estuarine Intertidal Emergent Marsh	0.61	0.01	2.93
Estuarine Intertidal Scrub Shrub	0.07	<0.01	0.03
Estuarine Intertidal Reef	-	-	-
Estuarine Intertidal Unconsolidated Shore Sand	1.56	0.01	-
Estuarine Intertidal Unconsolidated Shore Mud	-	-	-
Jurisdictional Ditch	<0.01 (18 lf)	-	-
Palustine Emergent	0.50	-	0.02
Palustrine Forested	0.13	-	-
Palustrine Scrub Shrub	0.25	<0.01	0.14
Palustrine Unconsolidated Bottom	0.14	-	-
Total	22.37	0.47	3.15
Lower Perrenial, Riverine	<0.01 (3 lf)	-	-
Intermittent, Riverine	-	-	-

2. Habitat Condition Assessment (HCA) and Impacts Permanent Impacts ■ Estuarine Subtidal Open Water – Breakdown Deep: 15ft – 30ft (acres) Shallow Deeper: 30ft – 45ft (acres) Mid-Depth: Resource - Estuarine Subtidal Open Water (photic zone): < 6.6ft (acres) Estuarine Subtidal Open Water - Fills North Island Expansion 0.60 13.18 1.77 South Island Expansion 0.14 0.27 2.83 0.07 Willoughby Bay – Grading & Outfall Reconstruction 0.02 4th View – EB Widening/Ramp 0.01 4th View – Navy Clearing 0.06 (not included in total) Bay Ave – EB Road Widening 0.13 Oastes Creek - Culvert 0.02 0.99 Subtotal: Estuarine Subtidal Open Water - Fills 13.45 4.60 0.07 Estuarine Subtidal Open Water - Piles 0.11 0.28 0.06 Totals 1.10 13.73 4.66 0.07

